

Planning Committee Meeting

#### 11 October 2022





#### 21/00635/REMMAJ

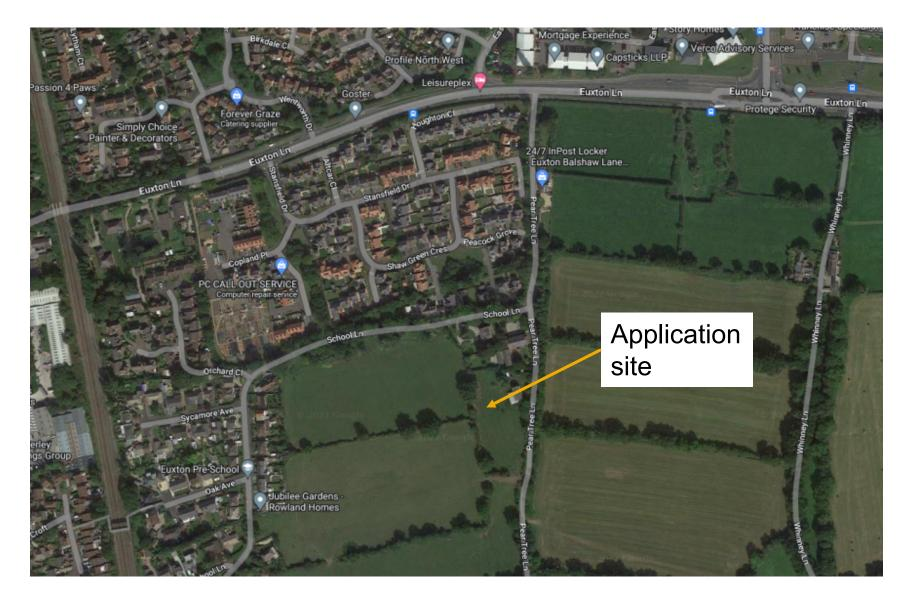
Land Between Pear Tree Lane And School Lane Pear Tree Lane, Euxton

Reserved matters application (appearance, landscaping, layout, and scale) for the erection of 131no. dwellings and associated infrastructure pursuant to outline planning permission ref: 19/00654/OUTMAJ / appeal ref: APP/D2320/W/20/3247136

## **Location plan**



#### **Aerial Photo**



# Site layout plan



# **Reynold House Type**



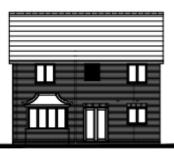
front elevation



side elevation



side elevation



rear elevation



GROUND FLOOR PLAN

FIRST FLOOR PLAN

# **Bowes House Type**

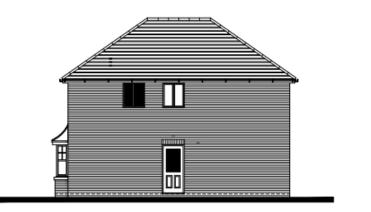


**GROUND FLOOR PLAN** 

## **Bonington House Type**

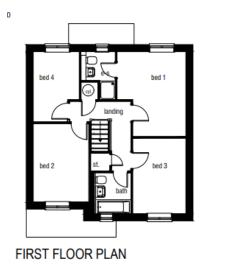






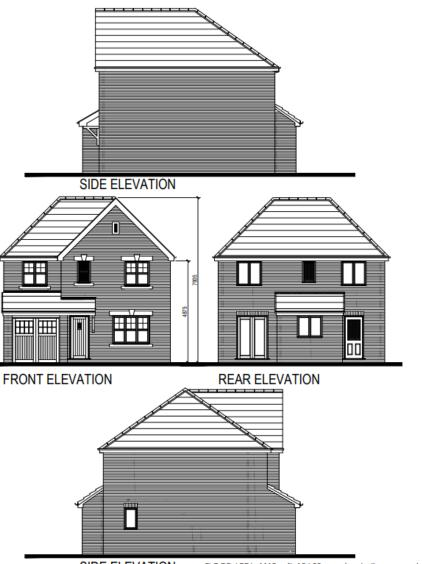


# **Holbrook House Type**



7997 utilty kitchen garage lounge

GROUND FLOOR PLAN



SIDE ELEVATION

FLOOR AREA: 1119sq.ft. 104.00sq.m. (excluding garage)

## **Brantwood House Type**



Kitchen Family Family

GROUND FLOOR PLAN





SIDE ELEVATION

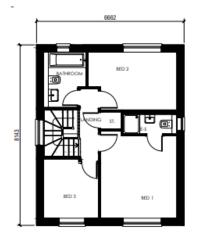


Floor Area - 122.34sqm/1317sqft

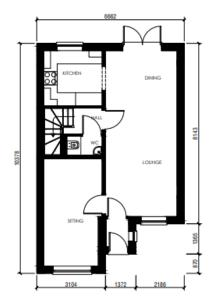
# **Bressingham House Type**



# **Adlington House Type**



FIRST FLOOR





FRONT ELEVATION



SIDE ELEVATION



REAR ELEVATION



SIDE ELEVATION

#### Site photos





## Site photos



